Midwest and Great Plains Climate-Drought Outlook 21 August 2014

Dr. Jeff Andresen
State Climatologist
Michigan State University
andresen@msu.edu
517-432-4756











Flooding along I-696 in Warren, MI 11 AUG 2014 Photo courtesy of NBC News

General Information

Providing climate services to the Central Region

- Collaboration Activity Between:
 - State Climatologists
 - Doug Kluck & John Eise (NOAA/NWS)
 - American Association of State Climatologists
 - Midwest and High Plains Regional Climate Centers
 - National Drought Mitigation Center/USDA
- * Access to Future Climate Webinars and Information
- * http://www.drought.gov/drought/content/regional-programs/regional-drought-webinars
- * http://mrcc.isws.illinois.edu/webinars.htm
- * http://www.hprcc.unl.edu/webinars.php
- Operator Assistance for questions at the end

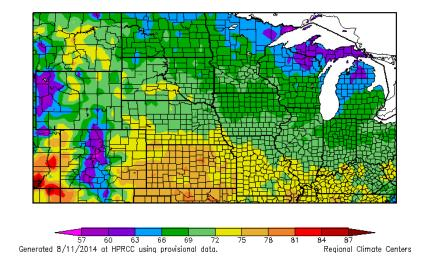
Agenda

- * Current Conditions
- * Impacts
 - * Flooding
 - * Agriculture
- * Outlooks
 - * El Niño

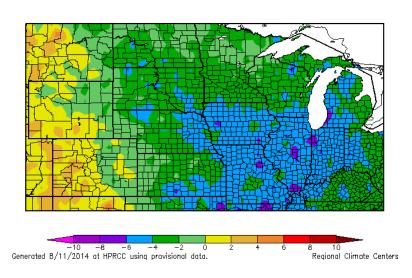
Review/Current Conditions

July Temperatures

Temperature (F) 7/1/2014 - 7/31/2014



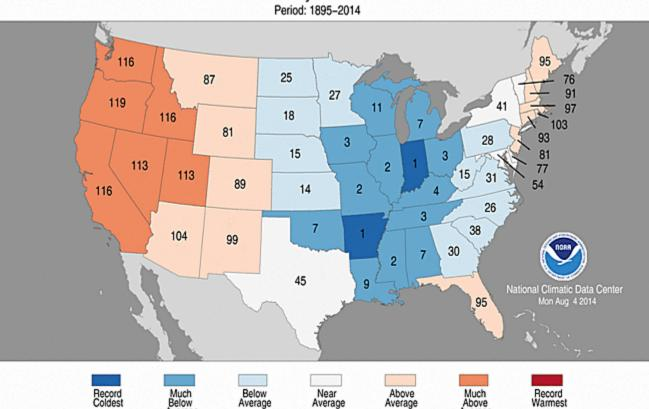
Departure from Normal Temperature (F) 7/1/2014 - 7/31/2014



Much cooler than normal regionwide

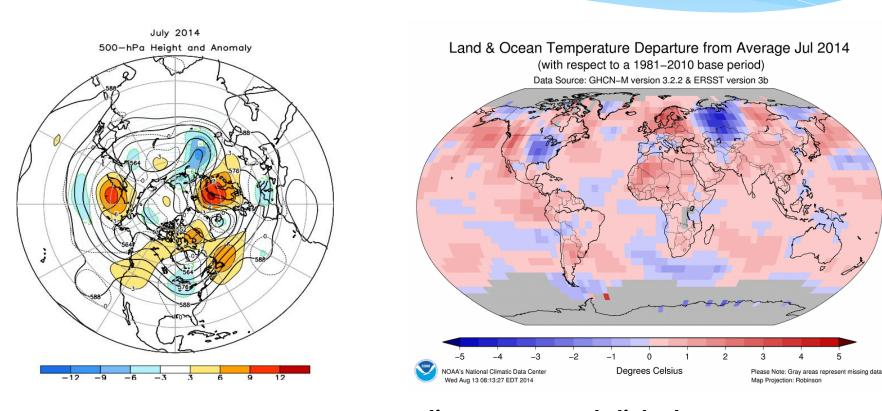
July Temperatures

Statewide Average Temperature Ranks July 2014



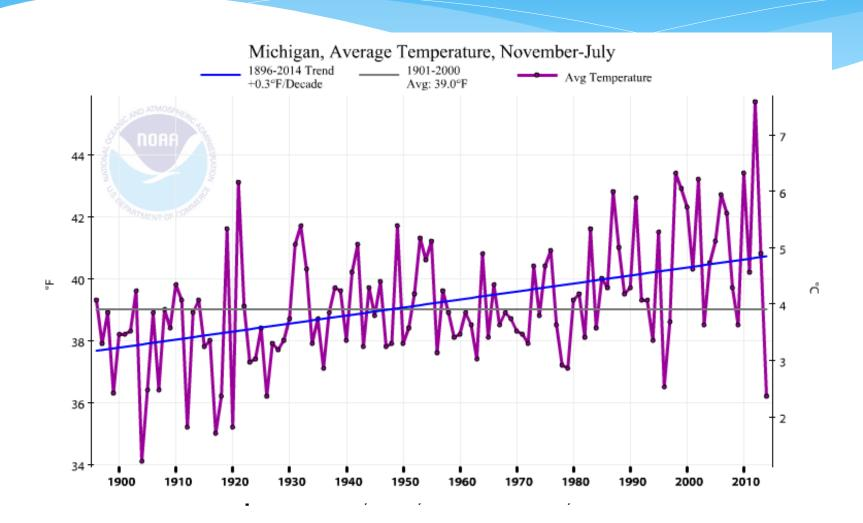
(120)

July Temperatures



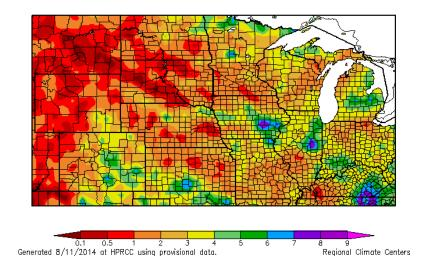
Temperature anomalies were strongly linked with the mean upper air pattern

November – July Temperatures 1895-2014

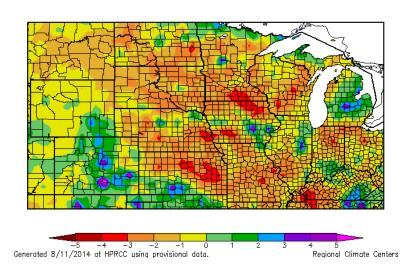


July Precipitation Totals

Precipitation (in) 7/1/2014 - 7/31/2014

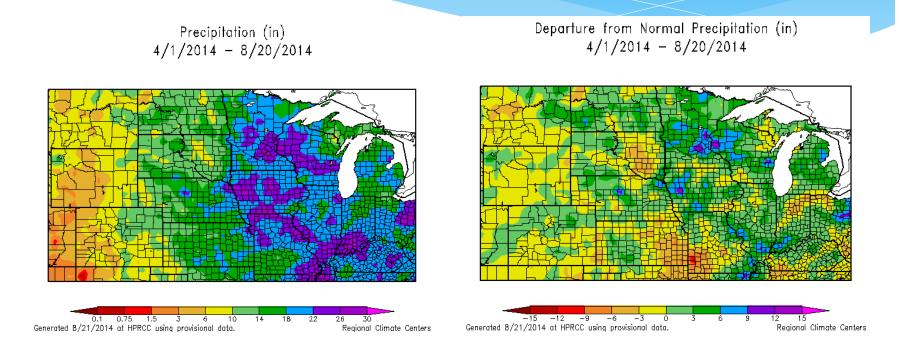


Departure from Normal Precipitation (in) 7/1/2014 - 7/31/2014



Most of Midwest turned drier

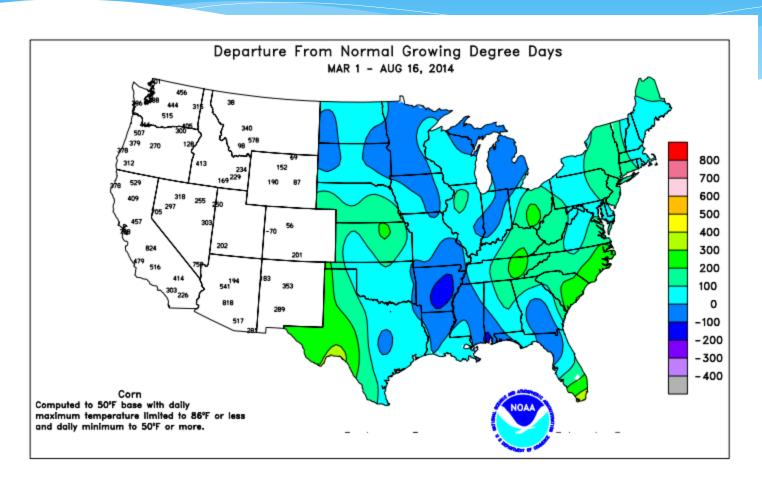
Total Growing Season Precipitation



Seasonal surpluses N, NE, deficits SW

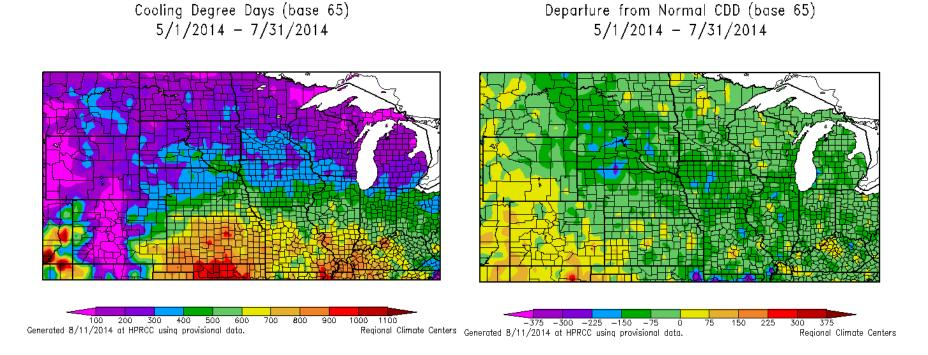
Impacts

Total Growing Season GDDs



Surpluses west, east, deficits north, south

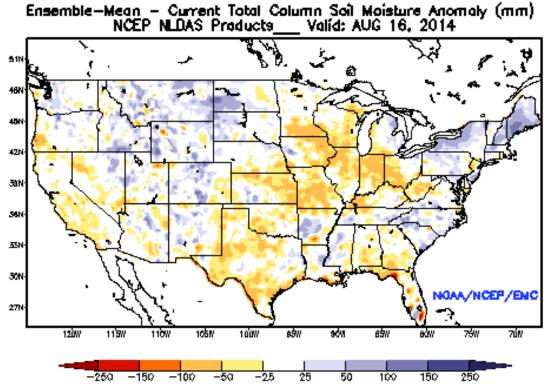
Cooling Degree Day Accumulations



Deficits most areas, lower electricity bills

Soil Moisture status

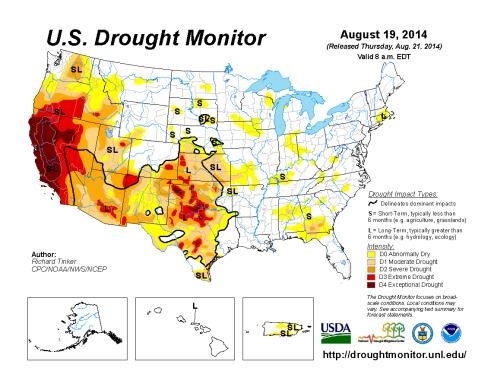
Deficits have developed in recent weeks across central and other parts of the region

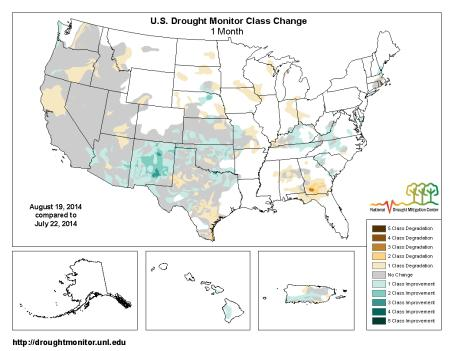






Soil Moisture status

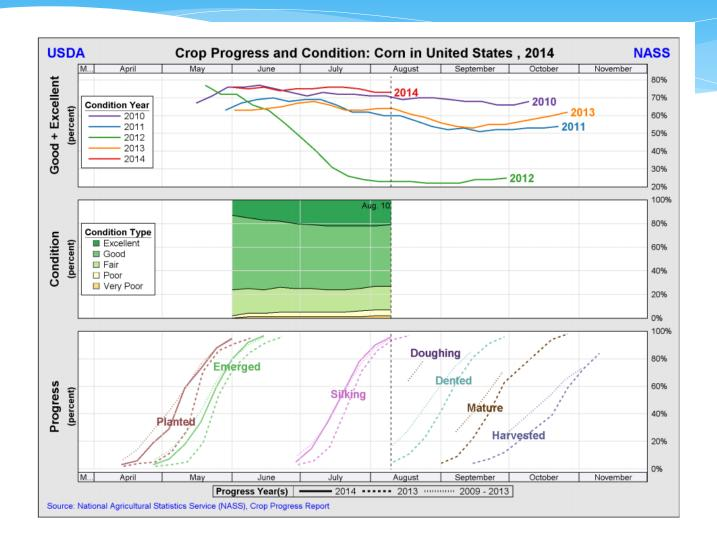




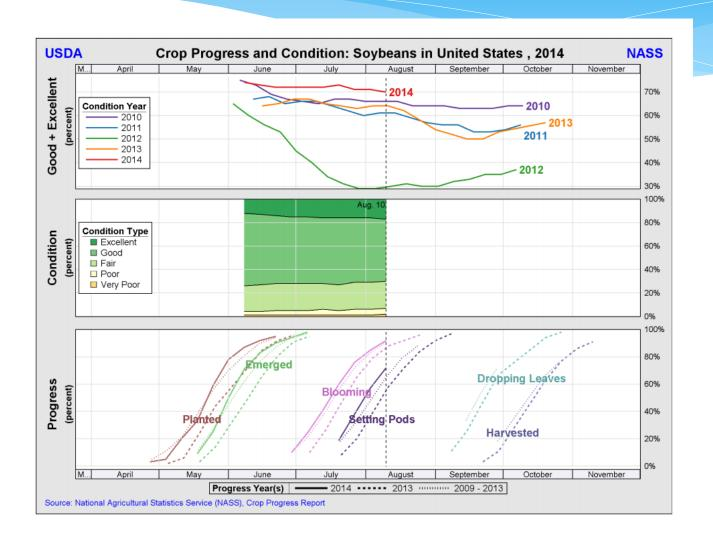
Impacts

Agriculture

Crop Progress and Condition: Corn

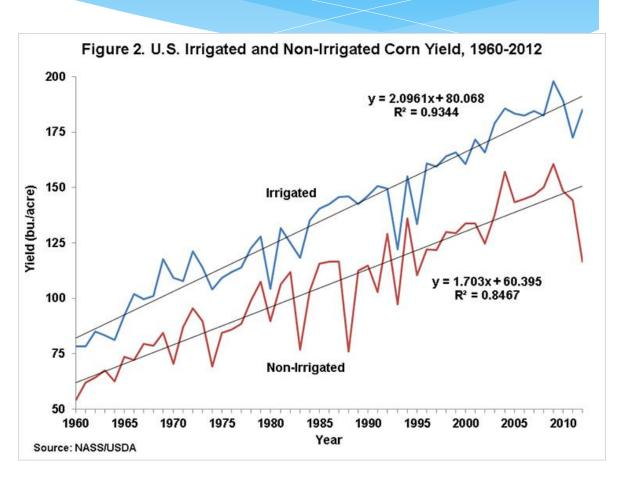


Crop Progress and Condition: Soybean



Cool, Wet Growing Seasons and Midwestern Crop Yields

High corn and soybean yields in the Midwest are strongly linked with cooler and wetter than normal growing seasons



Ag summary

- Crop conditions across much of the region are good to excellent with high potential yields
- Crops progressed through sensitive reproductive stages with adequate soil moisture
- Crops generally progressing at or near normal rates of development except northern sections where they lag behind normal
- * Growing concern about late planted crops reaching maturity prior to first killing freeze across northern sections

Impacts

Regional Flooding

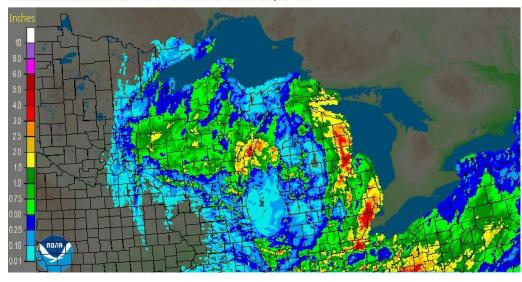
Flooding issues

- * A slow-moving frontal boundary led to heavy rainfall and flooding across sections of Missouri during the first week of August, leading to several days of flash flooding. Near 15 inches of rain was recorded in Waynesville, MO in a two-day period, with one-day totals of 6 inches or more were common across the width of the southern part of Missouri. The communities of Branson and Hoillister, MO were especially hard hit, necessitating waterborne rescues.
- * A series of training thunderstorms brought 3-6 inches in less than 12 hours resulting in widespread flooding across SE Lower Michigan on the 11th. Preliminary damage estimates are in excess of \$500M.



Flood Event of August 11th, 2014

Michigan: 8/12/2014 1-Day Observed Precipitation
Valid at 8/12/2014 1200 UTC- Created 8/14/14 23:32 UTC



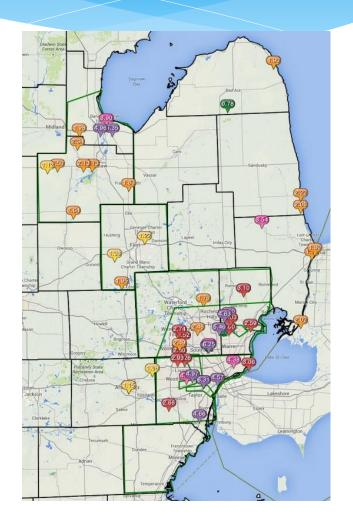
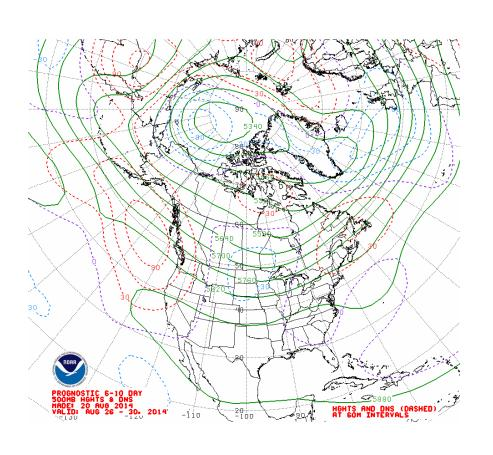
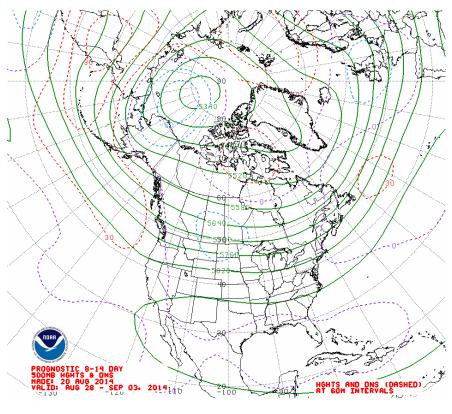


Image courtesy of Iowa Environmental Mesonet (IEM)

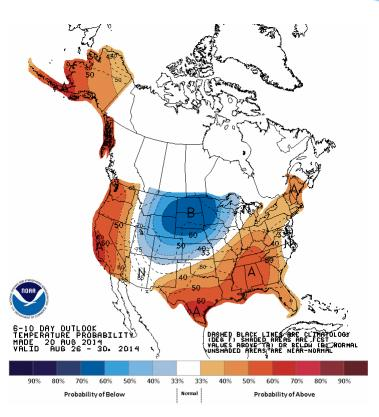
Outlooks

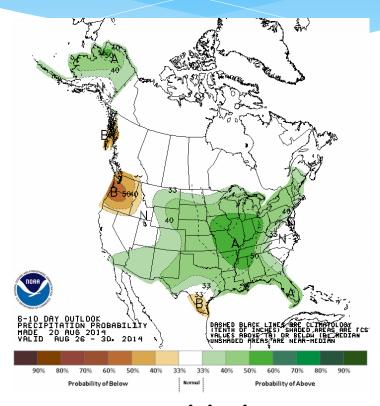
Forecast Upper Air Flow Aug 26-30 and Aug 28- Sep 3, 2014





Temperature and Precipitation Probabilities for 26-30 August 2014



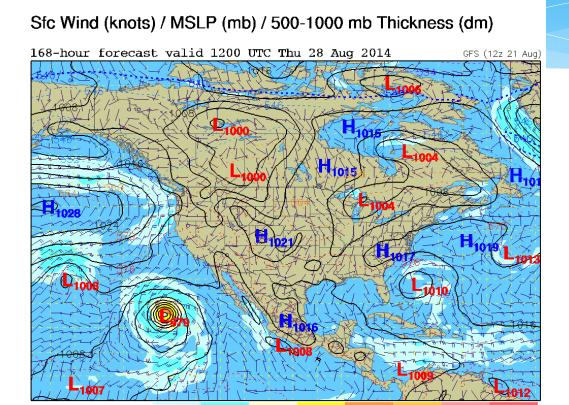


Temperature

Precipitation

http://www.cpc.ncep.noaa.gov/products/predictions/610day/index.php

Tropical Influences?



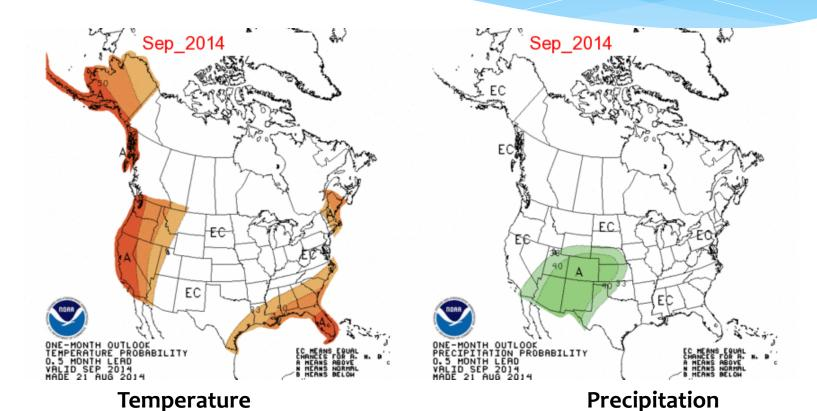
Latest forecast guidance suggests an increase in tropical cyclone activity in the vicinity of the southern USA, including the NW Atlantic Basin

100

15

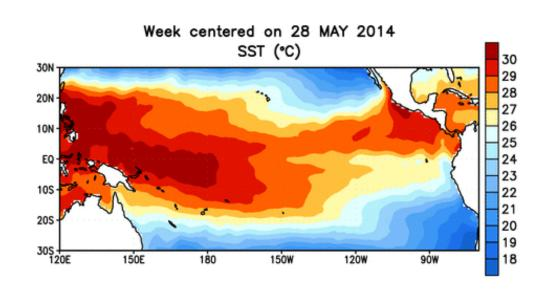
20

September Temperature and Precipitation Probabilities



http://www.cpc.ncep.noaa.gov/products/predictions/30day/

El Nino Development?



CPC/IRI Probabilistic ENSO Outlook

Updated: 10 August 2014

While it has decreased relative to previous outlooks, the forecast chance of El Niño remains at about 65% during the No. Hemisphere fall and early

winter.

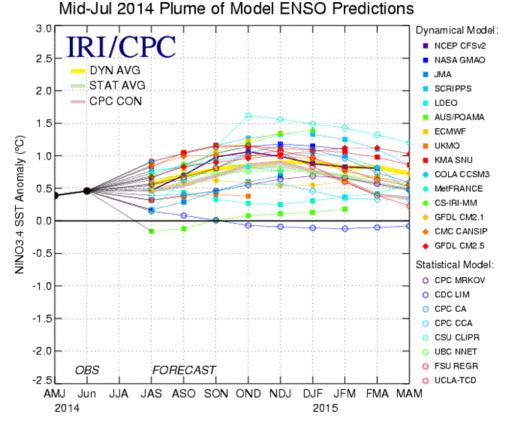
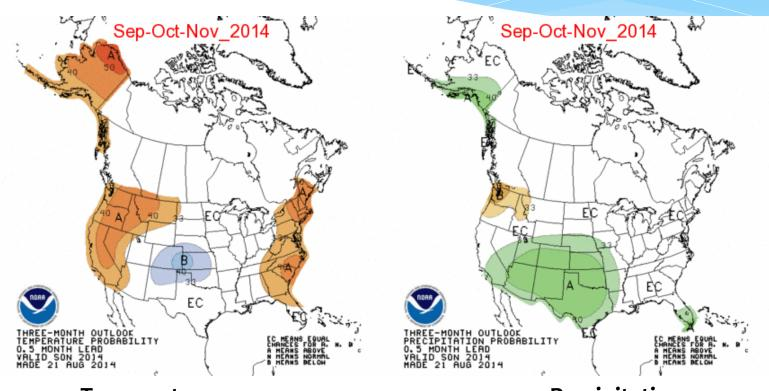


Figure 6. Forecasts of sea surface temperature (SST) anomalies for the Niño 3.4 region (5°N-5°S, 120°W-170°W). Figure updated 15 July 2014.

3 Month Temperature and Precipitation Probabilities

(September - November)

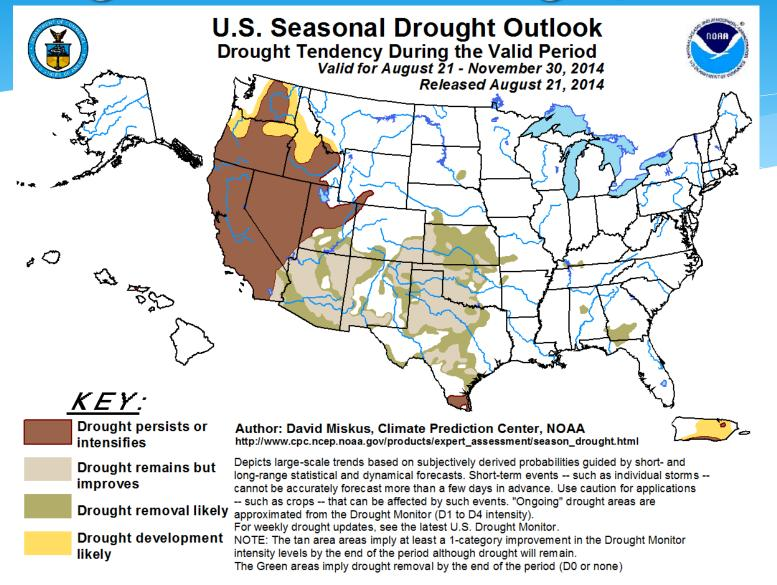


Temperature

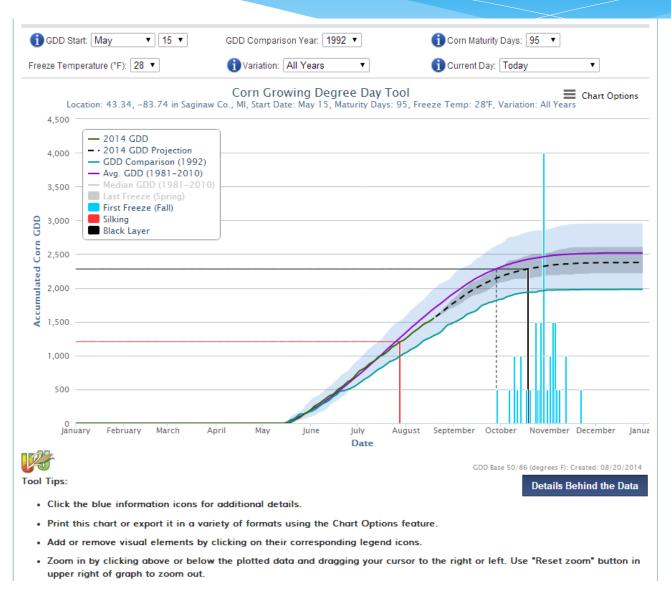
Precipitation

http://www.cpc.ncep.noaa.gov/products/predictions/long_range/seasonal.php?lead=1

Drought Outlook through 30 Nov.



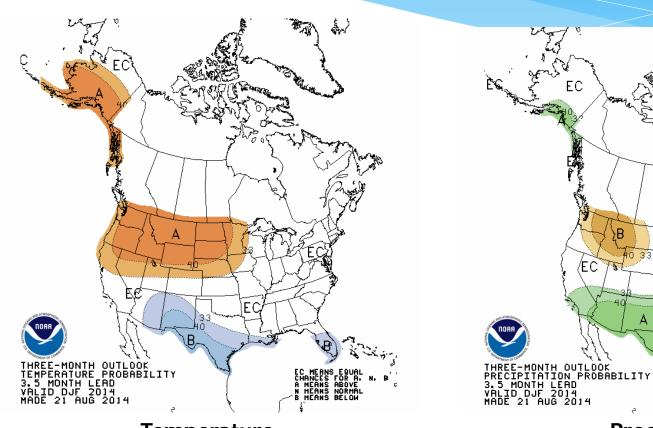
Crop Maturity Before First Frost?



Source: GDD.AgClimate4U.org

Winter Outlook

(December 2014 – February 2015)



Precipitation

EC

Temperature

http://www.cpc.ncep.noaa.gov/products/predictions/long range/seasonal.php?lead=1

Summary - Conditions

- * Generally cooler than average across much of the region, although hot weather has developed recently across sections of the region
- * Overall, seasonal precipitation surpluses continue across most of the region, but some areas have become dry in recent weeks
- * Crops generally in good to excellent condition

Summary - Outlooks

- * Warmer next several days, then average to cooler more likely by first week of September.
- Wetter than normal conditions likely regionwide through early September
- * Increasing concern for late planted crops reaching maturity prior to first freeze across northern sections
- * Cooler and wetter than normal across central Great Plains during the fall
- * El Nino still likely warmer and drier than normal conditions possible across much of the region during the upcoming winter

Further Information - Partners

Today's and Past Recorded Presentations and:

- http://mrcc.isws.illinois.edu/webinars.htm http://www.hprcc.unl.edu
- NOAA's National Climatic Data Center: www.ncdc.noaa.gov
 - Monthly climate reports (U.S. & Global): www.ncdc.noaa.gov/sotc/
- NOAA's Climate Prediction Center: <u>www.cpc.ncep.noaa.gov</u>
- Climate Portal: <u>www.climate.gov</u>
- U.S. Drought Portal: www.drought.gov
- National Drought Mitigation Center: http://drought.unl.edu/
- State climatologists
 - * http://www.stateclimate.org
- Regional climate centers
 - * http://mrcc.isws.illinois.edu
 - * http://www.hprcc.unl.edu

Thank You and Questions?

Questions:

- * Climate:
- * Jeff Andresen: andresen@msu.edu, 517-432-4756
- * Dennis Todey: dennis.todey@sdstate.edu, 605-688-5141
- * Doug Kluck: doug.kluck@noaa.gov, 816-994-3008
- * John Eise: john.eise@noaa.gov, 816-268-3144
- * Mike Timlin: mtimlin@illinois.edu; 217-333-8506
- * Natalie Umphlett: numphlett2@unl.edu; 402 472-6764
- * Brian Fuchs: bfuchs2@unl.edu 402 472-6775
- * Weather:
- * crhroc@noaa.gov

Winnipeg, MB 2013/2014 Snow Removal Pile, 15 AUG 2014

